

Originator: Mike Kinnaird /

Martin Farrington

Tel: 224 3816

# Report of the Director of City Development

**Scrutiny Board (City Development)** 

Date: 7<sup>th</sup> July 2009

**Subject: Woodhouse Moor Park Consultation on Barbecue Use** 

Electoral Wards Affected: Headingley, Hyde Park and Woodhouse	Specific Implications For:  Equality and Diversity  Community Cohesion
Ward Members consulted (referred to in report)	Narrowing the Gap
Eligible for Call In	Not Eligible for Call In (Details contained in the report)

#### **EXECUTIVE SUMMARY**

- 1. This report provides a response to matters that arose during the meeting following the report to Scrutiny Board (City Development) on 9<sup>th</sup> June 2009.
- 2. It provides a background to the issue of barbecue use on Woodhouse Moor Park leading to a consultation process, including the delivery of 9,982 questionnaires to each household within an 800m catchment zone.
- 3. DBS, the company used to carry out delivery of the questionnaires, have confirmed that delivery took place in all but 1 case of those notified, although council officers are not able to prove this unequivocally. Of the 15 streets where queries concerning non-delivery have been received, responses were received from adjacent houses on the same street in 9 cases (60%).
- 4. The number of questionnaire returns received was 587 as at 15<sup>th</sup> June, a return rate of 5.88%, which, based on feedback from DBS, is understood to be a reasonable rate of return for this type of questionnaire.
- 5. Members are requested to note the content of the report.

# 1.0 Purpose Of This Report

1.1 This report provides a response to matters that arose during the meeting following the report to Scrutiny Board (City Development) on 9<sup>th</sup> June 2009. This is in the context of a recent consultation exercise with stakeholders on the issue of barbecue use at Woodhouse Moor Park, and follows a deputation to full council and subsequent report to Executive Board on 8<sup>th</sup> October 2008.

# 2.0 Background Information

- 2.1 Over the years problems with the use of portable barbecue units on Woodhouse Moor has led to the Council considering the most appropriate way to manage this issue. At present barbecues are prohibited on Woodhouse Moor and all other parks within the Leeds Metropolitan Borough under byelaws revised in 2008. However, it is evident that barbecues are a popular activity by some users of the park, although there is also opposition to this activity.
- 2.2 Although the Parks and Countryside service have consistently maintained a policy of not allowing barbecues on Woodhouse Moor Park, the difficulty of enforcing this has led the service to consider the provision of a suitable area on the park for barbecues as a potential pragmatic solution. This option can be considered as there is a clause in the byelaws that allows designated areas for barbecues.
- 2.3 At the meeting of Full Council on the 2<sup>nd</sup> July 2008 a deputation was received regarding a number of issues concerning Woodhouse Moor Park, where in particular opposition to a designated barbecue area was expressed. The response to these issues was submitted in a report to Executive Board on the 8<sup>th</sup> October 2008. The minutes of this meeting stated that the proposal to consult on the potential for a barbecue area in the park was noted.
- 2.4 Following the outcome of the report to Executive Board, a consultation methodology was developed in order to gauge opinion on this issue and inform any decision on this matter from all stakeholders involved. Accordingly, there were 3 primary means of consultation. First, a household survey to all residences within a defined catchment area around the park also sent to relevant community organisations, and second, open consultation events on the issue and finally consultation with the statutory agencies such as the Police and Fire Authorities. The consultation commenced on 20<sup>th</sup> March and analysis of responses from all stakeholders will be based on those received at the end of June.

# 3.0 Main Issues

3.1 The household questionnaire was sent out at the end of March 2009 to 9,982 households that fell within an 800m catchment zone around the park. A plan showing the extent of the catchment area is contained in Appendix 1. Properties were selected from the Local Land and Property Gazetteer (LLPG), which allowed every property within the consultation zone eligible for the payment of Council Tax to be identified, including residences occupied by students. Scrutiny Board requested the number of returned questionnaires which is 587 as at 15<sup>th</sup> June, a return rate of 5.88%. Based on feedback from DBS, this is understood to be a reasonable rate of return for this type of questionnaire. With regard to questionnaires found to be photocopied, only 1 was identified which will not be included in the analysis.

- 3.2 The questionnaire that was prepared asked respondents whether they wanted a designated barbecue area or not. A copy of the questionnaire and other enclosures were included in the previous report. However Scrutiny Board requested a copy of the envelope used for the enclosures and thus delivered to each household. This is reproduced in Appendix 2, from which it is also evident that questionnaires did not include a name or address. The size of the envelope is approximately as shown in the appendix, with actual size C5 (162mm x 229mm).
- 3.3 An issue was raised at the Scrutiny Board meeting concern the timing of the questionnaire given that many students were away over the Easter recess, and that a return date was not stated. The Leeds University website confirms that term 2 finished on Friday 20<sup>th</sup> March 2009, and term 3 commenced on Monday 20<sup>th</sup> April, therefore students were off for a 4 week period. The questionnaires were distributed during the first week they were off, however these would have been available to be filled in when students returned, and these responses would have been considered valid given that no return date was indicated.
- 3.4 The company used to send out the questionnaires was Distribution Business Services (DBS). DBS have ISO9001:2001 quality management accreditation and Direct Marketing Association accreditation and thus monitor the effectiveness of their delivery. The previous report provided a summary of queries made where it was stated that a questionnaire was not received. A table containing these queries in detail is included at Appendix 3. As indicated, with the exception of Kensington Court, DBS have been able to confirm delivery in each case although council officers are not able to prove this unequivocally. It can also be observed that of the 12 other streets within the catchment area, responses were received from properties on the same street in 8 cases.
- 3.5 Following the scrutiny board meeting, 217 emails were forwarded by a ward member to an officer from Parks and Countryside regarding the issue of barbecues on Woodhouse Moor Park. Analysis of these emails reveals that 166 concerned issues with barbecues in the park in general, leaving 51 emails on the consultation process itself. Of these 51, there were 12 complaints of not receiving questionnaires, 2 of which were outside the area and a further 2 did not include an address that could be checked. The remaining 8 cases included 5 that are already identified in the table in Appendix 3, and therefore leaves 3 new addresses for which a query has been raised due to non receipt of the questionnaire. These along with an additional 2 others that were identified from other correspondence received are set out in the following table.

Address	Responses received in adjacent properties
1 Grosvenor Mount LS6 2DX	1
3 Ashwood Villas LS6 2EJ	1
39, Grosvenor Park Gardens LS6 2PL	13
4 Grosvenor Terrace LS6 2DY	0
41, Ash Grove LS6 1AX	0

3.6 All of these addresses are in the catchment area and in each of these cases DBS has been able to confirm delivery although council officers are not able to prove this unequivocally. In 3 out of 5 cases responses have been received from properties in the same street, and indeed the first 2 streets in the above table are also contained in the table of queries in Appendix 3.

- 3.7 A list of all the streets in the 800m catchment area is included as Appendix 4, a total of 551 streets. It should be noted that this data was passed to DBS Limited who in turn used their own data management systems to produce a delivery schedule. Appendix 5 includes a list of streets within the catchment area where responses could be identified. It should be noted that a request was made on the questionnaire to include the postcode of the respondent in order to determine the spread and effectiveness of the consultation. It is not therefore a prerequisite that a postcode must be included in order for the response to be considered as valid. As indicated there were 587 responses, and a full postcode was included in 548 cases, thus in 39 cases it was not possible to identify the location of the respondent. A list of the streets for the 548 responses is included at Appendix 5, a total of 155 streets. Appendix 6 illustrates the spread of responses identified in the catchment area. From this data it is evident that there is generally an even spread throughout, although it is acknowledged that the area in zone 9 south of Saint Marks Road/Servia Hill and north of Woodhouse Lane contains no identifiable responses.
- 3.8 Scrutiny Board have requested that the option of carrying out the survey again should be considered. In considering this point, officers would ask it to be noted that the consultation process was designed to gauge opinions on the matter of barbecues on Woodhouse Moor Park from a broad range of stakeholders. To achieve this consultation methods were adopted that included writing to 65 community groups, open consultation meetings and the household survey in question.
- 3.9 In that sense the household survey was not a formal referendum, or the sole means of determining the outcome on this matter. It is important to be clear that there was never the intention for every citizen in the area to receive a questionnaire, nor was it the intention to give each citizen a vote on this matter. Rather, the purpose of the consultation exercise was to inform and add value to the decision making process, and considering that point, officers have held public meetings where views have clearly been expressed and are in the process of receiving the view of the statutory agencies. Responses have been received from community groups and 587 questionnaires have also been received along with correspondence from a number of individuals. Taking all of the above into account, officers conclude that they have a reasonable understanding of the range of views and strength of feeling on this matter to inform any future decision made. On that basis it is not felt there needs to be a re-run of the consultation process.

#### 4.0 Implications For Council Policy And Governance

4.1 The consultation exercise is an important prerequisite should planning permission be required to establish a designated barbecue area on Woodhouse Moor.

# 5.0 Legal And Resource Implications

- 5.1 The use of barbecues are the subject of byelaws which were discussed in the previous report to Executive Board. In summary barbecues are prohibited on Woodhouse Moor and all other parks within the Leeds Metropolitan Borough under the Leeds City Council Byelaw for Pleasure Grounds, Public Walks and Open Spaces (17th December 2008) section 11 clause (1). However the option to consider designated areas is appropriate as there is a clause permitting them in the above clause.
- The costs of the consultation exercise to date is £2,514, met within the Parks and Countryside revenue budget.

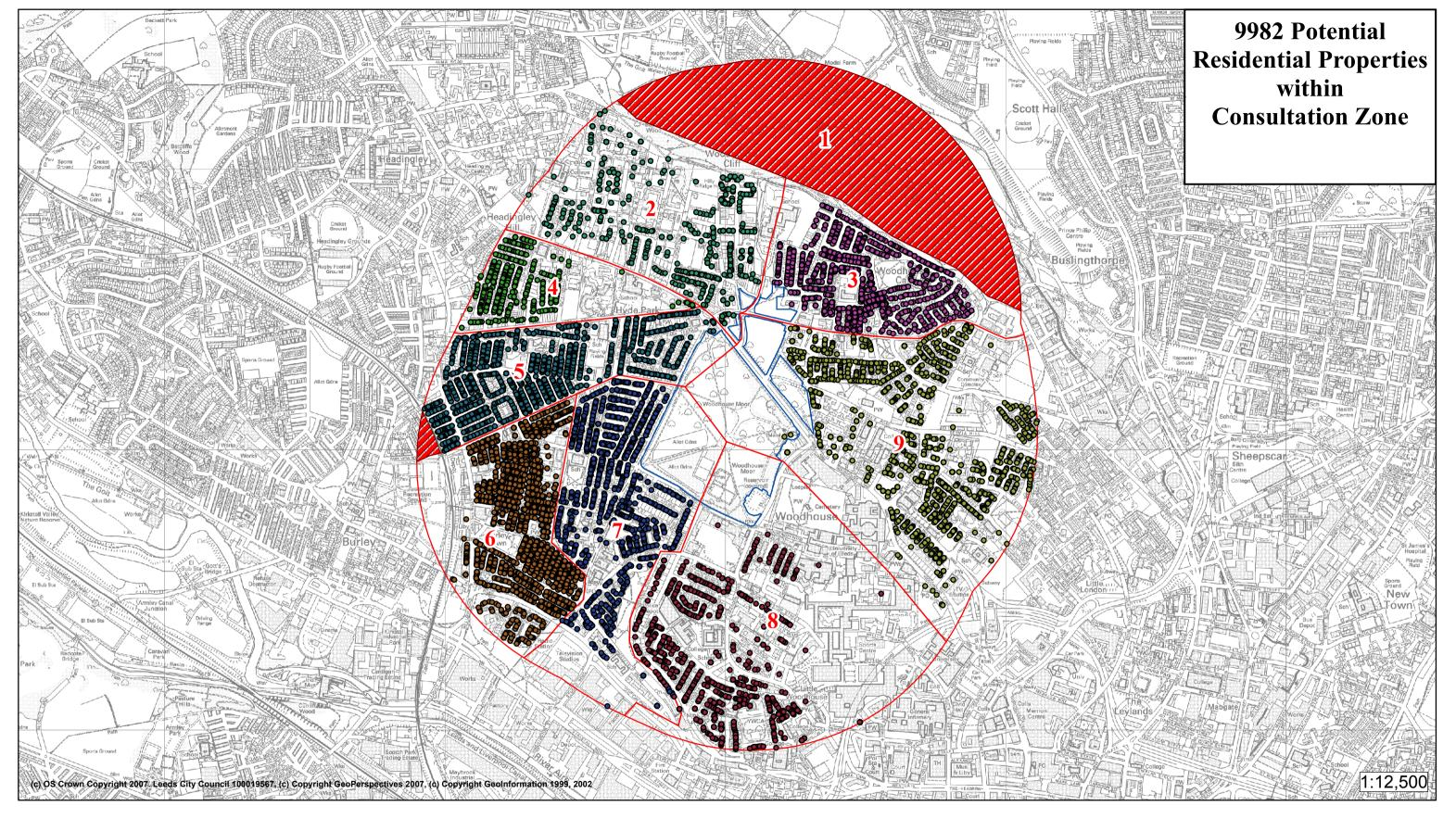
# 6.0 Conclusions

- The number of questionnaires returned was 587 as at 15<sup>th</sup> June, a return rate of 5.88%, which, based on feedback from DBS, is understood to be a reasonable rate of return for this type of questionnaire.
- DBS have confirmed delivery was made in all but 1 case although council officers are not able to prove this unequivocally. Of the 15 streets where queries have been received, in 9 cases responses were received from houses in the same street (60%).

# 7.0 Recommendations

7.1 That members note the content of the above report.

Appendix 1:	Plan showing	the extent of t	the catchment	area




# Woodhouse Moor Consultation Zone

Please Note: Data shown on this map has currently NOT been corrected according to the OS Positional Accuracy Improvement

- (c) Leeds City Council 2007
- (c) LA 100019567 Crown copyright 2007 (c) Copyright GeoPerspectives 2006, (c) Copyright Geoinformation 1999, 2002
- Programme. The map base used by Leeds City Council follows the Ordnance Survey data from Pre August 2004. A project will be undertaken at a later date to recheck the map base used and correct any misalignments.

# Legend Excluded Areas **Property Info for Distribution** Woodhouse Moor Park Postal Distribution Zones

Map Produced 2nd June 2009 by Richard Johnston-Hughes Parks and Countryside



# Appendix 2: Copy of Envelope Sent to Households

INFORMATION ABOUT YOUR LOCAL AREA



**Barbecues on Woodhouse Moor (Hyde Park)** 

Have your say!

Appendix 3: Queries report to Scrutiny Board (City Development) on 9<sup>th</sup> June 2009

Address	Postcode	Within Area	Delivery Confirmed by DBS YES/NO	Responses received in adjacent properties
11 Ashwood Villas	LS6 2DX	Yes	YES	1
1 Ashwood Terrace	LS6 2EH	Yes	YES	5
28 Chapel Lane	LS6 3BW	No	NO <sup>1</sup>	
4 North Hill Road	LS6 2ED	Yes	YES	0
Royal Park Avenue	LS6 1JJ	Yes	YES	2
Sycamore Close	LS6 2EH	Yes	YES	5
16 Royal Park Road	LS6 2HQ	Yes	YES	3
15 Grosvenor Mount	LS6 2DX	Yes	YES	1
26 Kensington Court	LS6 1SJ	Yes	NO <sup>2</sup>	11
EndeCliffe Mews	LS6 2BF	Yes	YES	0
42 Cliff Road	LS6 2ET	Yes	YES	3
11 Richmond Road	LS6 1BX	Yes	YES	0
83 Clarendon Road	LS2 9LY	Yes	YES	0
85 Clarendon Road	LS2 9LY	Yes	YES	0
91 Clarendon Road	LS2 9LY	Yes	YES	0
32-38a Hyde Park Terrace	LS6 1BJ	Yes	YES	10

<sup>&</sup>lt;sup>1</sup> Outside consultation zone <sup>2</sup> Confirmed by redelivery

# **Appendix 4: List of Streets in Catchment Area**

**Back Claremont Grove** 

Alexandra Grove **Back Claremont Terrace Back Walmsley Road Back Clarkson View Back Welton Avenue** Alexandra Road **Back Cliff Mount Archery Place Back Welton Grove** Archery Road **Back Delph Mount Back Welton Mount Archery Street Back Glossop Street Back Welton Place Archery Terrace Back Grosvenor Terrace Back Winfield Grove** Ash Grove **Back Harold Grove Back Woodstock Street** Ashville Avenue **Back Hartley Avenue** Bagby Road Ashville Grove **Back Hartley Grove** Beamsley Grove Ashville Road **Back Headingley Terrace Beamsley Mount** Ashville Terrace Back Hessle Avenue Beamsley Place Beamsley Terrace Ashville View **Back Hessle Mount** Belle Vue Court Access Ashwood Terrace **Back Hessle Terrace** Road **Back Hessle View** Ashwood Villas Belle Vue Road Autumn Avenue Back Hyde Terrace **Belmont Grove** Back Hyde Villas Autumn Grove **Beulah Grove** Autumn Place Back Ibbetson Place **Beulah Mount** Back Kelso Gardens **Autumn Street Beulah Street** Footpath Autumn Terrace Back Kelso Road **Beulah Terrace Back Albert Terrace Back Kendal Lane Beulah View Back Archery Place Back Kensington Terrace** Blackman Lane **Back Archery Road Back Kings Avenue** Blandford Gardens **Back Archery Street Back Kingston Terrace** Blandford Grove **Back Archery Terrace Back Lucas Street** Blenheim Avenue Back Ash Grove **Back Manor Drive** Blenheim Court Back Ashville Avenue **Back Manor Terrace** Blenheim Crescent **Back Ashville Grove Back Marlborough** Blenheim Grove Back Ashville Road Gardens Blenheim Square Back Ashville Terrace Back Marlborough Grove Blenheim View **Back Ashwood Terrace** Back Mayville Avenue Blenheim View Footpath Back Autumn Road **Back Mayville Place** Blenheim Walk **Back Autumn Terrace Back Mayville Street Bottomleys Buildings** Back Beamsley Grove **Back Mayville Terrace Brandon Road Back Beamsley Mount Back Meadow View** Branksome Place **Back Beamsley Terrace Back Midland Road Branksome Street Back Blandford Gardens Back Montpelier Terrace** Branksome Terrace Back Blandford Grove **Back Moorland Terrace Broadway Avenue** Back Blenheim Avenue **Back Mount View Broadway Avenue Back Blenheim Terrace Back Norwood Grove** Footpath **Back Boundary Terrace Back Norwood Place Brudenell Avenue** Back Brudenell Grove **Back Norwood Road Brudenell Grove Back Brudenell Mount Back Norwood Terrace Brudenell Mount** Back Brudenell Road Back Park View Avenue **Brudenell Road** Back Buckingham Mount **Back Pearson Terrace Brudenell Street Back Burchett Grove** Back Providence Avenue **Brudenell View Back Burchett Place Back Quarry Mount Buckingham Avenue** Back Burley Lodge Road Terrace **Buckingham Drive Back Burley Lodge** Back Regent Park **Buckingham Grove** Terrace Terrace **Buckingham Mount Back Carberry Place Back Regent Terrace Buckingham Road Back Carberry Road Back Richmond Mount Burchett Grove Back Carberry Terrace Back Ridge Mount Burchett Place Back Chestnut Avenue** Terrace **Burchett Terrace Back Chiswick Terrace Back Rosebank Crescent Burley Lodge Place Back Churchill Gardens Back School View Burley Lodge Road Back Claremont Avenue** Back Spring Grove Walk **Burley Lodge Street** 

**Back Thornville Row** 

**Appendix 4: List of Streets in Catchment Area Burley Lodge Terrace** Cross Cliff Road Hanover Way **Burley Road** Cross Hartley Avenue Harland Square Burley Road Industrial Cross Kelso Road Harold Avenue Estate Access Road Cross Quarry Street Harold Grove **Burley Street** Cross Regent Park Harold Mount **Bussey Court** Avenue Harold Place Calverley Street Cross Speedwell Street Harold Road Cambridge Road Cross Westfield Street Harold Square Cambridge Road Cross Woodstock Street **Harold Street** Footpath **Crossfield Street** Harold Terrace Carberry Place Crowther Place Harold View Carberry Road **Cumberland Road** Harold Walk Carberry Terrace **Delph Court** Hartley Avenue Cardigan Lane Delph Lane Hartley Avenue To Cardigan Road **Delph Mount** Johnston Street Footpath **Cathcart Street Delph View** Hartley Crescent **Chancellor Street** Dene House Court Hartley Gardens Chapel Fold **Denison Road** Hartley Grove Chestnut Avenue Hartwell Road **Devon Close** Chestnut Grove **Devon Road** Hawkins Drive Chestnut Place **Devonshire Gardens** Headingley Lane Chestnut Road Headingley Lane **Duxbury Rise** Chestnut Street Footpath **Dyers Court Access Road** Chiswick Street Headingley Rise **Ebberston Grove** 

Chiswick Terrace Headingley Terrace **Ebberston Place** Chorley Lane Hessle Avenue **Ebberston Terrace** Christopher Road Hessle Mount **Ebor Mount** Churchill Gardens Hessle Place **Ebor Place** Claremont Avenue Hessle Road **Ebor Street** Claremont Grove Hessle Street **Edwin Road** Claremont View Hessle Terrace Elizabeth Street Clarendon Place Hessle View Elm Street Clarendon Road Hessle Walk Eltham Close Clarendon Way Hill Top Place Eltham Court Hill Top Road Clarkson View Eltham Drive Hill Top Street Cliff Lane Eltham Gardens Cliff Mount Holborn App Car Park Eltham Rise

(S/L) **Cliff Mount Street Endecliffe Mews** 

Holborn Approach **Cliff Mount Terrace** Fenton Street Holborn Court Cliff Road Finsbury Road

Holborn Court Footpath Cliff Road Gardens **Ganton Close** Holborn Estate Footpath Cliff Side Gardens Glossop Grove Holborn Gardens

Cliff Terrace Glossop Mount Holborn Green Cloberry Street Glossop Street

Holborn Green Footpath **Consort Street** Glossop View

Holborn Grove Consort Terrace Grosvenor Hill Holborn Street Consort View **Grosvenor Mount** Holborn Terrace Consort Walk Grosvenor Park Gardens

Holborn Towers Access Constance Gardens Grosvenor Road Road

Constance Way Grosvenor Road Footpath Holborn View Craven Road Meanwood Valley Trail Holborn Walk Cromer Place **Grosvenor Terrace** Hollis Place Cromer Street Hall Grove

Hopewell Place **Cromer Terrace** Hanover Avenue Howden Gardens Cross Burley Lodge Road Hanover Mount Howden Place Cross Chancellor Street Hanover Square Hyde Park Close Cross Chestnut Grove Hanover Walk

### **Appendix 4: List of Streets in Catchment Area**

Hyde Park Place Hyde Park Road Hyde Park Terrace Hyde Place Hyde Street Hyde Terrace

Inner Ring Road John Street Johnston Street Kelsall Avenue Kelsall Grove Kelsall Place Kelsall Road

Kelso Court Access Road

Kelso Gardens Kelso Place Kelso Road Kelso Street Kendal Bank

Kelsall Terrace

Kendal Carr Footpath Kendal Close Kendal Grove Kendal Lane Kendal Rise Kendal Road

Kendal Walk Footpath Kensington Terrace Kings Avenue Kings Road Kingston Terrace

Leicester Close
Leicester Grove
Leicester Place
Leslie Terrace
Lifton Place

Little Woodhouse Street

Livinia Grove
Lofthouse Place
Low Close Street
Lucas Court
Lucas Place
Lucas Street
Lyddon Terrace
Manor Avenue
Manor Drive
Manor Terrace
Manor View
Marian Road
Marian Terrace
Marlborough Gardens
Marlborough Grove

Marlborough Grove Marsh Street Marsh Vale Mayville Avenue Mayville Place Mayville Road Mayville Street
Mayville Terrace
Meadow View
Meanwood Road
Melville Close
Melville Gardens
Melville Place
Melville Road
Midgley Gardens
Midgley Place
Midgley Terrace

Midland Passage
Midland Road
Moor View
Moorfield Street
Moorland Avenue
Moorland Road
Moseley Place

Mount Preston Street
New Woodhouse Lane
North Grange Mews
North Grange Mount
North Grange Road
North Hill Court
North Hill Road
North West Road
Norwood Grove
Norwood Mount
Norwood Place
Norwood Road
Norwood Terrace
Norwood View
Oakfield

Norwood View
Oakfield
Orville Gardens
Park Lane
Park View Avenue
Park View Road
Pearson Avenue

Pearson Grove
Pearson Terrace
Pennington Court (S/L)
Pennington Grove
Pennington Place
Pennington Street
Pennington Terrace
Pleasant Court
Providence Avenue
Providence Road
Providence Terrace
Quarry Mount Place
Quarry Mount Street
Quarry Mount Terrace

Quarry Mount Te Quarry Place Quarry Street Queens Road Raglan Road Rampart Road Raven Road
Regency Court
Regent Park Avenue
Regent Park Terrace
Regent Terrace
Richmond Avenue
Richmond Mount
Richmond Road
Rider Road

Rider Road To Hartley Crescent Footpath Ridge Mount Ridge Road Ridge Road To Meanwood Road

Footpath Rillbank Lane

Rillbank Lane Footpath

Rillbank Street
Rosebank Crescent
Rosebank Gardens
Rosebank Road
Royal Park Avenue
Royal Park Grove
Royal Park Mount
Royal Park Road
Royal Park Terrace
Royal Park View
School View

Servia Estate Footpath Servia Gardens

Servia Garden Servia Hill Servia Road Shay Court Shay Street

Servia Drive

Shay Street Footpath Speedwell Mount Spenceley Street Spring Grove Terrace Spring Grove View Spring Grove Walk Springfield Mount St Johns Avenue St Johns Close St Johns Grove St Johns Road St Marks Avenue St Marks Road St Marks Street Stott Road Studio Road Sycamore Close The Crescent The Maltings The Poplars **Thomas Street** 

# **Appendix 4: List of Streets in Catchment Area**

Thoresby Place Thornville Avenue Thornville Court Thornville Crescent Thornville Grove Thornville Mount Thornville Place Thornville Road Thornville Row Thornville Street

Thornville Terrace Thornville View **Unity Close** University Road Vernon Road Vicarage Road

Victoria Court Mews Victoria Road Victoria Street Victoria Terrace Walmsley Road

Well Close Place Footpath Welton Grove Welton Mount Welton Place Welton Road Wesley Court Westfield

Westfield Court Access

Road

Westfield Crescent Westfield Road Westfield Road To

Rosebank Road Footpath

Westfield Terrace William Street Willow Approach Willow Avenue Willow Close Willow Garth Willow Road

Willow Terrace Road

Winfield Grove Winfield Place Winfield Terrace Winstanley Terrace Woodhouse Cliff Woodhouse Cliff To Cliff

Terrace Footpath

Woodhouse Community

Centre Footpath Woodhouse Lane Woodhouse Square Woodhouse Street Woodsley Green

Footpath

Woodsley Road Woodsley Terrace Wrangthorn Avenue Wrangthorn Place Wrangthorn Terrace

Count: 551

# Appendix 5: List of Streets where a response was indicated

Ashville Avenue **Ashwood Terrace** Ashwood Villas Autumn Avenue Autumn Grove Autumn Place **Autumn Street** Autumn Terrace Beamsley Grove **Beamsley Mount** Beamsley Place **Belle Vue Court** Belle Vue Road **Beulah View** Brudenell Avenue **Brudenell Grove** 

Brudenell Street
Brudenell View
Brundenell Road
Buckingham Road
Burchett Grove
Burchett Place
Burley Lodge Road
Cardigan Lane
Chestnut Avenue
Christopher Road
Clarendon Road
Clarkson View
Cliff Mount
Cliff Road

**Brudenell Road** 

Cliff Road Gardens Cliff Side Gardens Cross Cliff Road Cross Speedwell

Street
Delph Court
Delph Lane
Delph Mount
Dyers Court

Ebberston Terrace Elizabeth Street Eltham Close Eltham Drive Eltham Gardens Glossop Street Grosvenor Mount Grosvenor Park

Gardens

Grosvenor Road Hanover Square

Harold Avenue Harold Grove Harold Mount Harold Place
Harold Road
Harold Street
Harold Terrace
Harold View
Harold Walk
Hartley Avenue
Hartley Crescent
Hartley Gardens

Hartley Gardens Hartley Grove Headingley Lane Hessle Avenue Hessle Mount Hessle Place Hessle Terrace Hessle View Hessle Walk

Hill Top Street

Holborn Green
Holborn Street
Holborn View
Holborn Walk
Hopewell Place
Hyde Park Close
Hyde Park Road
Hvde Park Terrace

John Street
Johnston Street
Kelsall Avenue
Kelsall Grove
Kelsall Place
Kelsall Road
Kelsall Terrace
Kelso Gardens
Kendal Bank

Kensington Terrace
Kings Avenue
Lucas Street
Manor Drive
Marian Terrace
Mayville Place
Mayville Road
Mayville Terrace
Meadow View
Melville Gardens
Melville Place
Midland Road
Montpelier Terrace

Moorland Road Mount Preston Street North Grange Mews North Grange Mount North Grange Road Norwood Place Norwood Road Norwood Terrace Orville Gardens Pearson Grove Pearson Terrace Quarry Mount Street Quarry Mount Terrace

Quarry Place
Quarry Street
Richmond Avenue
Richmond Mount
Ridge Mount
Royal Park Avenue

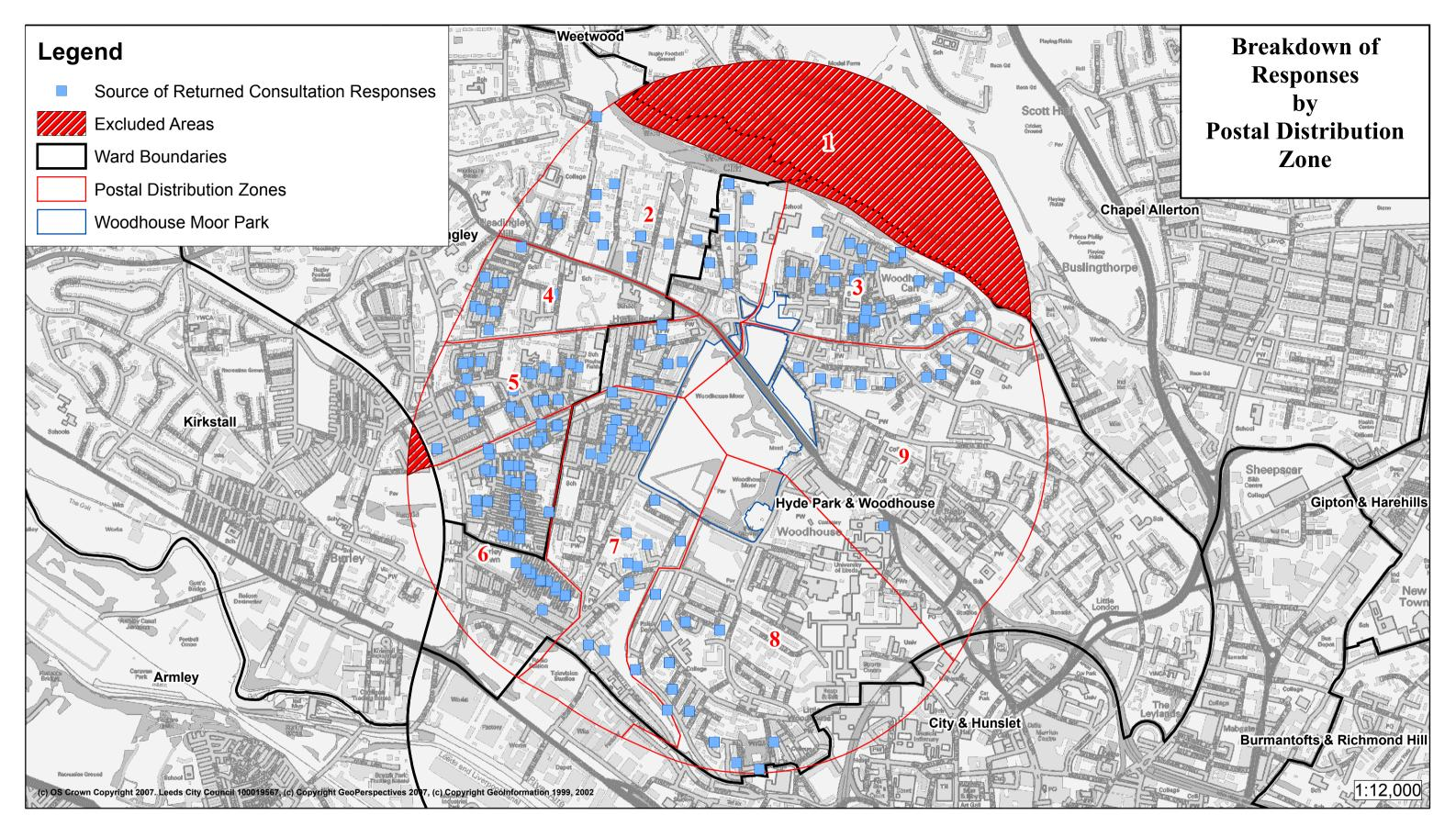
Royal Park Avenue Royal Park Mount Royal Park Road Royal Park Terrace Royal Park View School View Spring Grove View

Spring Grove Walk St Johns Close St Johns Road St Johns Terrace St Marks Road St Marks Street Sycamore Close The Poplars **Thomas Street** Thornville Avenue Thornville Crescent Thornville Grove Thornville Road Thornville Street Thornville Terrace Thornville View **Unity Close** Victoria Road Victoria Terrace

Walmsley Road
Welton Grove
Welton Mount
Welton Place
Westfield Crescent
Westfield Road
Woodsley Green
Woodsley Road
Woodsley Terrace
Wrangthorn Terrace

Count: 155

Appendix 6:	Plan showing	the streets wher	e responses were n	nade



# Woodhouse Moor Consultation Zone

Please Note: Data shown on this map has currently NOT been corrected according to the OS Positional Accuracy Improvement Programme. The map base used by Leeds City Council follows the Ordnance Survey data from Pre August 2004. A project will be undertaken at a later date to recheck the map base used and correct any misalignments.

(c) Leeds City Council 2007

(c) LA 100019567 Crown copyright 2007 (c) Copyright GeoPerspectives 2006, (c) Copyright Geoinformation 1999, 2002

Map Produced 10th June 2009 by Richard Johnston-Hughes Parks and Countryside

